





Plenary 9-11 May 2023

# Mozambique's MRV Roadmap

The pathway towards ER payments

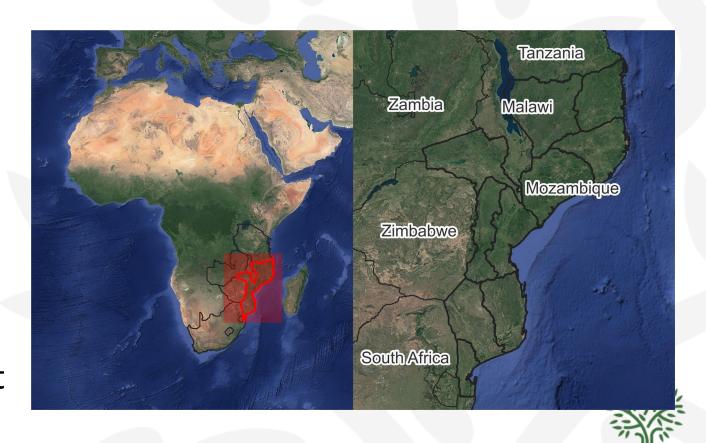
Muri Soares – MRV Unit



### Mozambique

- Country Area: 80 million ha
- Population: 33 million

- Forest area: 32 million ha
- Tropical dry forests (miombo)
- Among the highest deforestation of the continent



## Mozambique's MRV Roadmap

**National** Forest Inventory

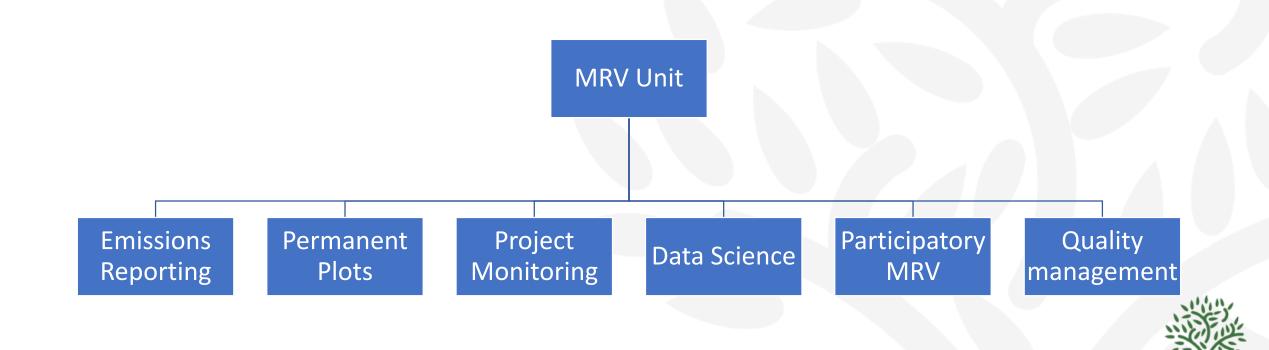
Activity data

Land use and land cover map

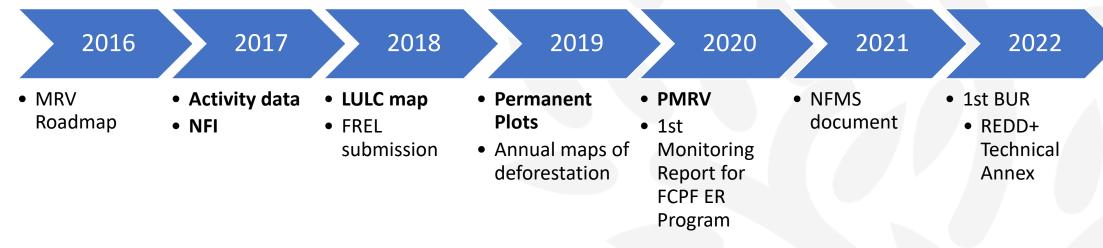
Permanent Sampling Plots **Participatory MRV** 



#### MRV Unit structure



## Mozambique's MRV Roadmap Milestones





#### **National Forest** Inventory

- 3420 plots
- Finalized in 2018
- Emission factors generated all terrestrial forests of Mozambique
- Used in:
  - Annual allowable cut
  - 1<sup>st</sup> FREL
  - FCPF ER Program
  - BUR submission












#### Activity data (2001-2016)

- Systematic sampling grid 4x4 km
- All land cover class changes
- Used in:
  - 1<sup>st</sup> FREL
  - FCPF ER Program Baseline
  - 1<sup>st</sup> BUR

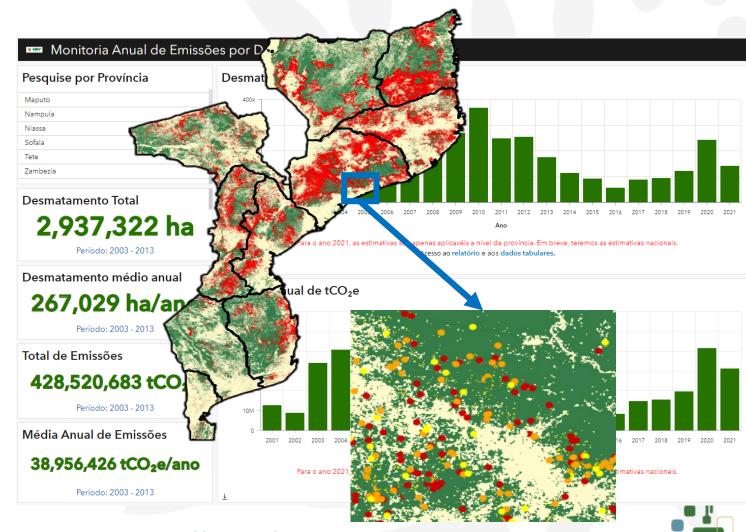






#### Activity data – Hybrid approach (2017->)

- Combination of wall-to-wall mapping and sampling
- 2017 present
- Produces annual estimates of deforestation
- Used in:
  - FCPF ER Program Monitoring
  - ERs in landscape projects
  - Emission estimates at national, provincial and district level

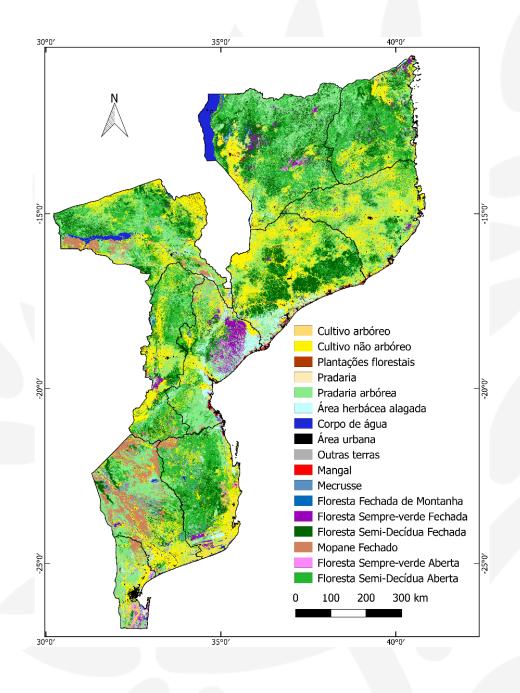


#### 2016 Land use and land cover map

 Combination of automatic classification and extensive manual editing

#### • Used in:

- Stratification of Permanent plot network
- Post-stratification of NFI results
- Historical vegetation map of Mozambique
- Red listing of ecosystems





#### Permanent Sampling Plots

- Essential for forest management
  - Species growth rates
  - **Forest Dynamics**
- Installation manual
- Quality assurance protocol
- 25/100 PSPs installed

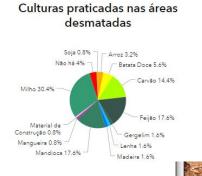


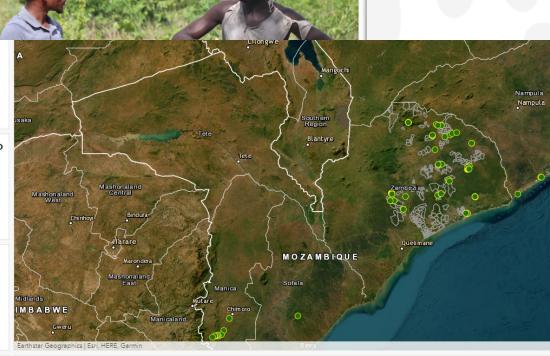
#### Participatory MRV

- Validation of deforestation maps and causes of deforestation
- Information sharing with local communities
- Data collection by all stakeholders: local government, NGOs, local communities.
- Collected 183 events of deforestation in 5 provinces

Pontos Verificados 183 % de Confimação de Desmatamento Causas de Desmatamento




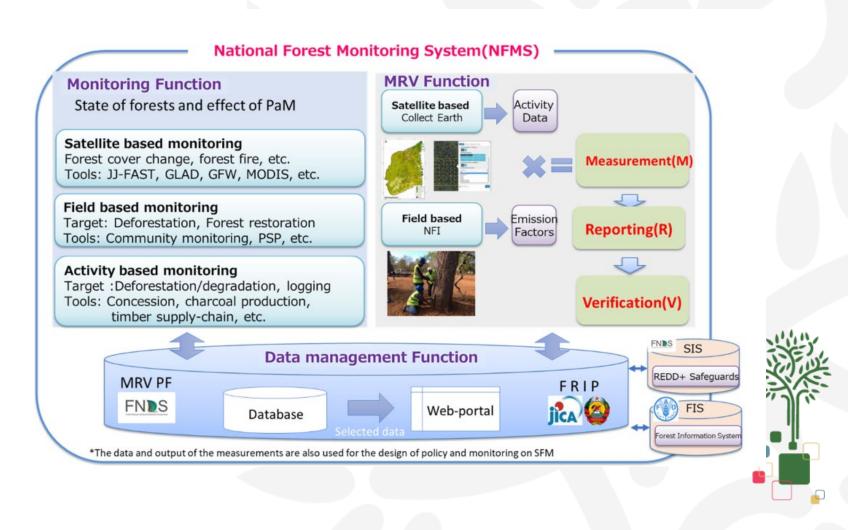






## Mozambique's NFMS





#### Next steps

- Annual monitoring Forest Degradation
- Implement PMRV at national scale
- Complete the Permanent Sampling Plot Network
- Continue supporting UNFCCC reporting:
  - 2nd BUR (2023)
  - 2nd FREL (2024)
  - 1st BTR (2024)



#### Visit us: http://www.fnds.gov.mz/mrv/





MRV

ACTIVIDADES

GALERIA

DOCUMENTOS

PLATAFORMA GEOESPACIAL

LINKS ÚTEIS



Geoportal

Estatísticas de

Desmatamento

Medicão e Monitoria

Registo de Programas e

Projectos

Participatory MRV (PMRV)

Parcelas de Amostragem

Permanentes (PAPs)

Outros Programas e

Projectos (FNDS)

Reuniões & Workshops



Trabalhos de Campo



Estudos



Capacitações



Trocas de Experiências

